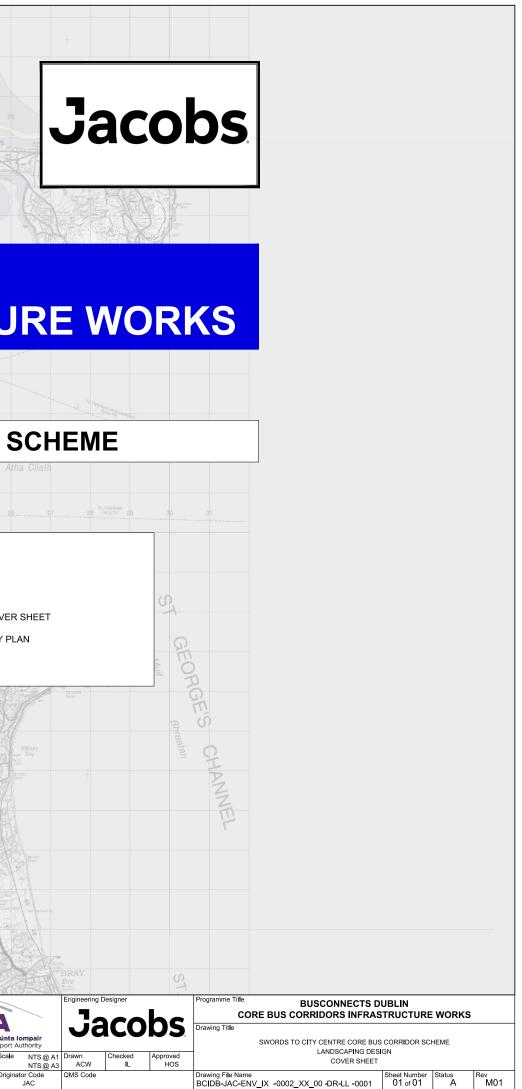
Landscaping General Arrangement









BUSCONNECTS DUBLIN CORE BUS CORRIDORS INFRASTRUCTURE WORKS

SWORDS TO CITY CENTRE CORE BUS CORRIDOR SCHEME

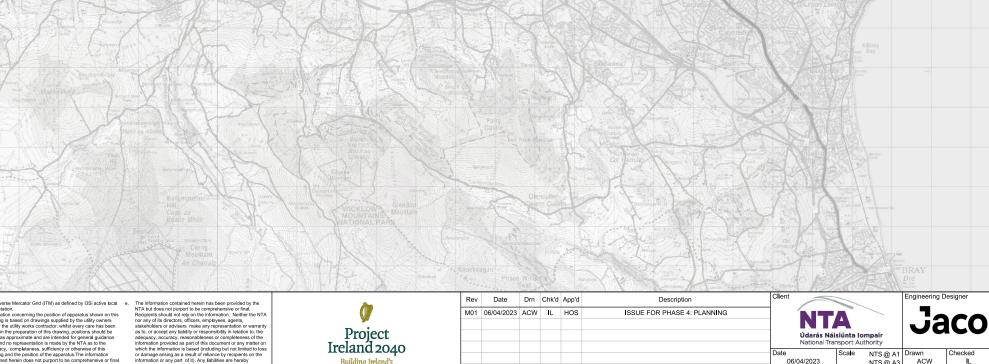
LANDSCAPING DESIGN

DRAWING SERIES NUMBER(S)

BCIDB-JAC-ENV_IX-0002_XX_00-DR-LL-0001 BCIDB-JAC-ENV_KP-0002_XX_00-DR-LL-0001 BCIDB-JAC-ENV LA-0002 XX 00-DR-LR-0001 to 0037

DRAWING SERIES DESCRIPTION

SWORDS TO CITY CENTRE CORE BUS CORRIDOR SCHEME. LANDSCAPING DESIGN. COVER SHEET SWORDS TO CITY CENTRE CORE BUS CORRIDOR SCHEME, LANDSCAPING DESIGN, KEY PLAN SWORDS TO CITY CENTRE CORE BUS CORRIDOR SCHEME, LANDSCAPING DESIGN

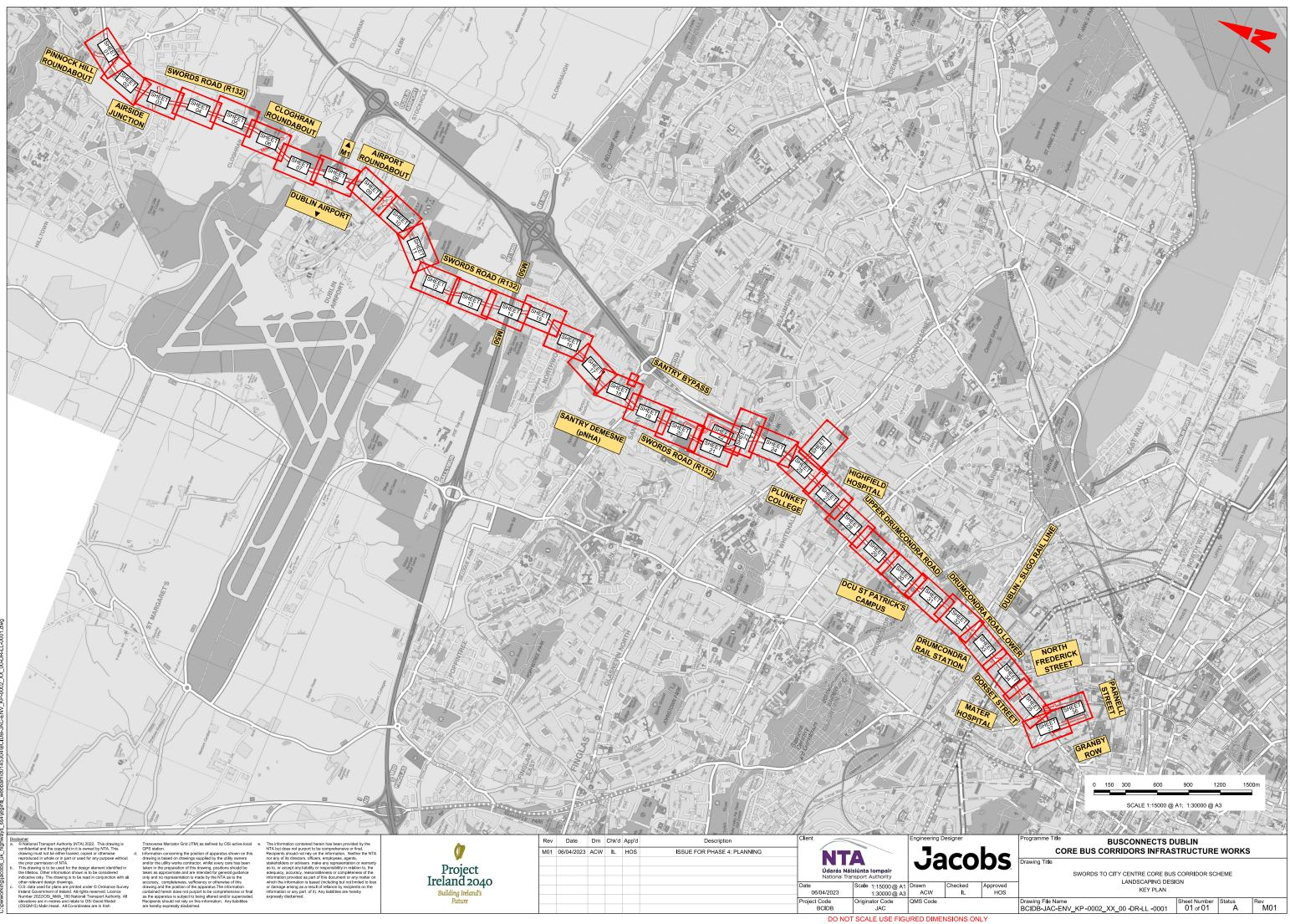


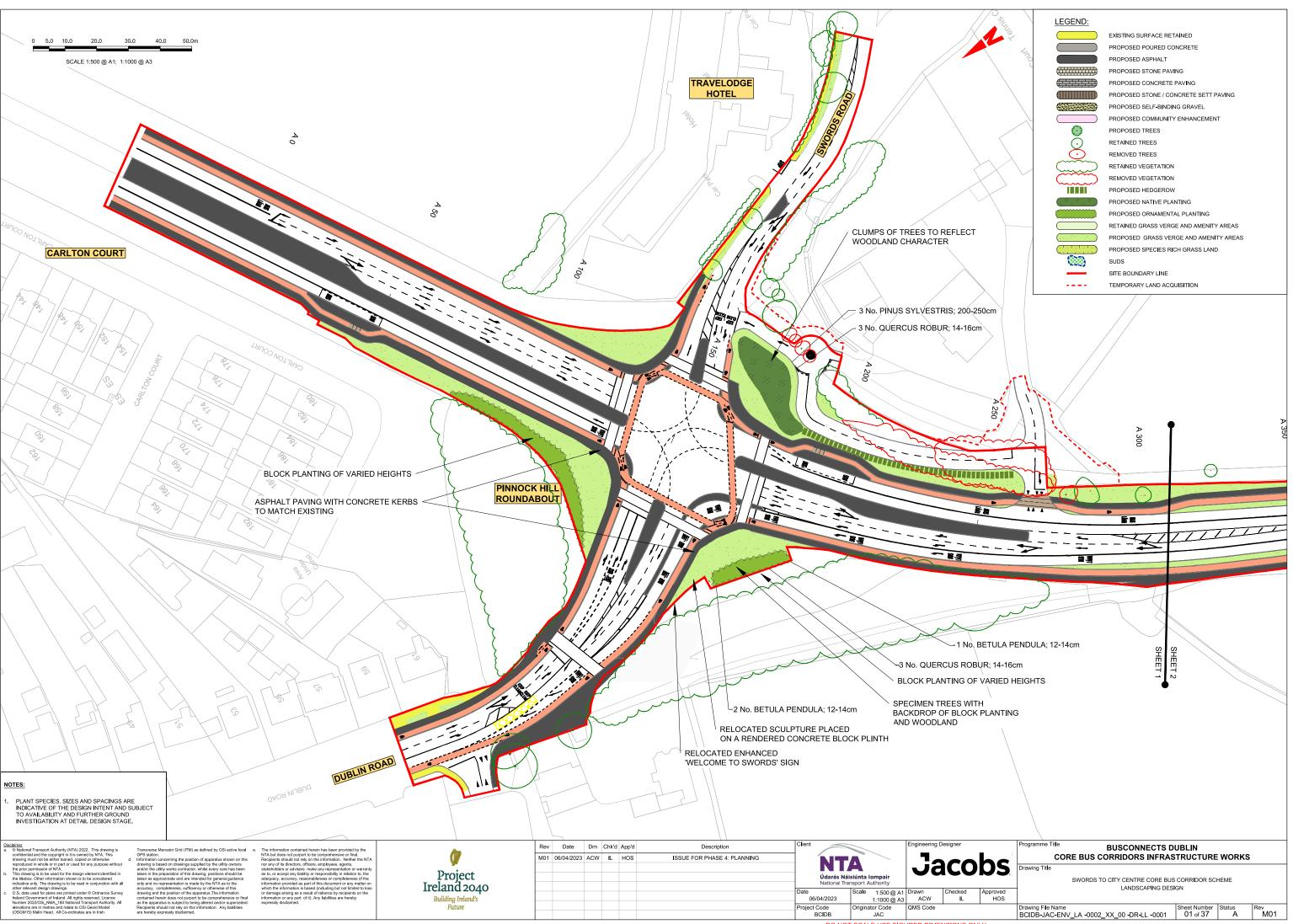
DO NOT SCALE USE FIGURED DIMENSIONS ONLY

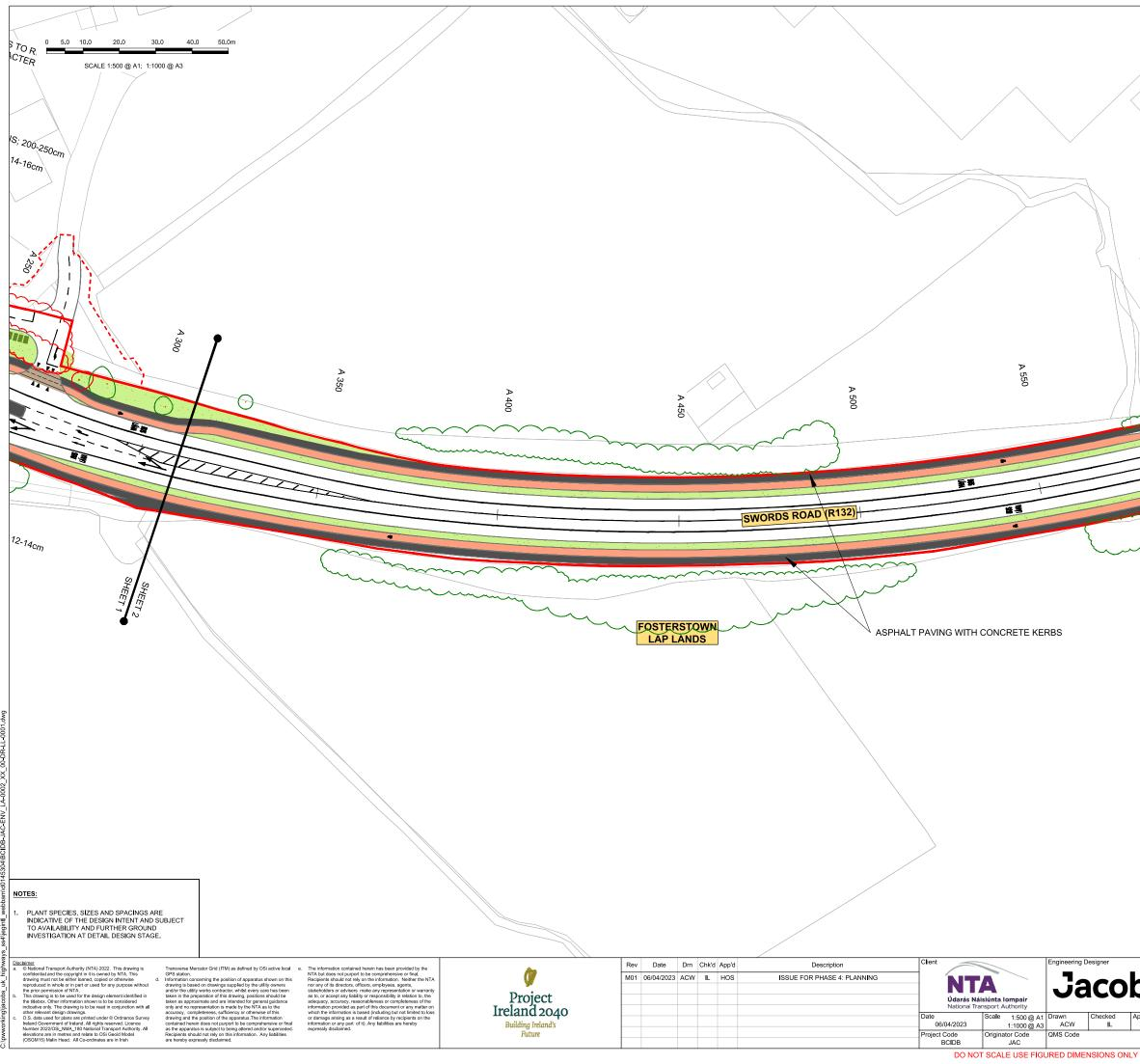
ect Code BCIDB

ansport Authority (NTA) 2022. This drawing is nd the copyright in it is owned by NTA. This opyright in it i

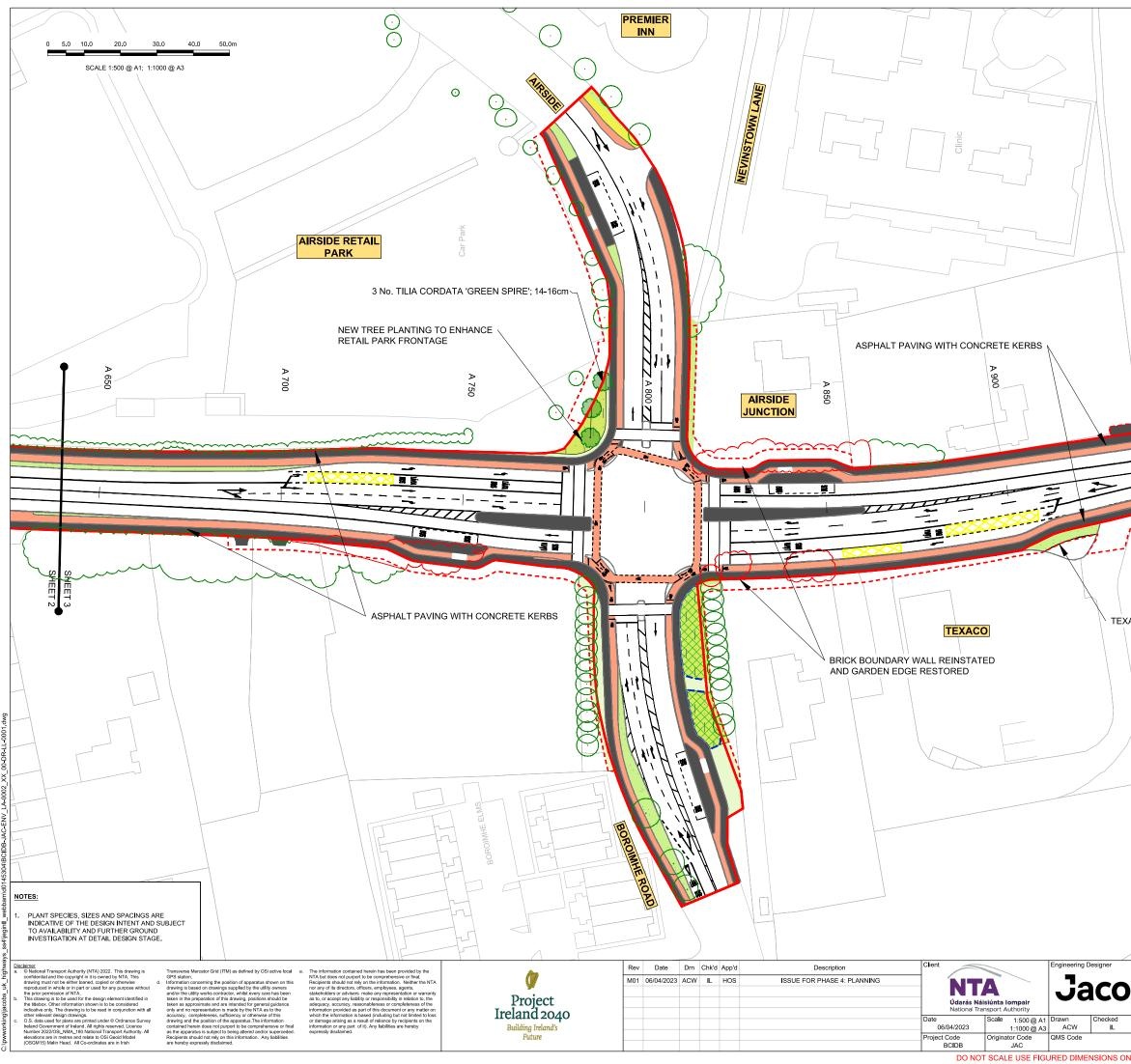
Building Ireland's Future





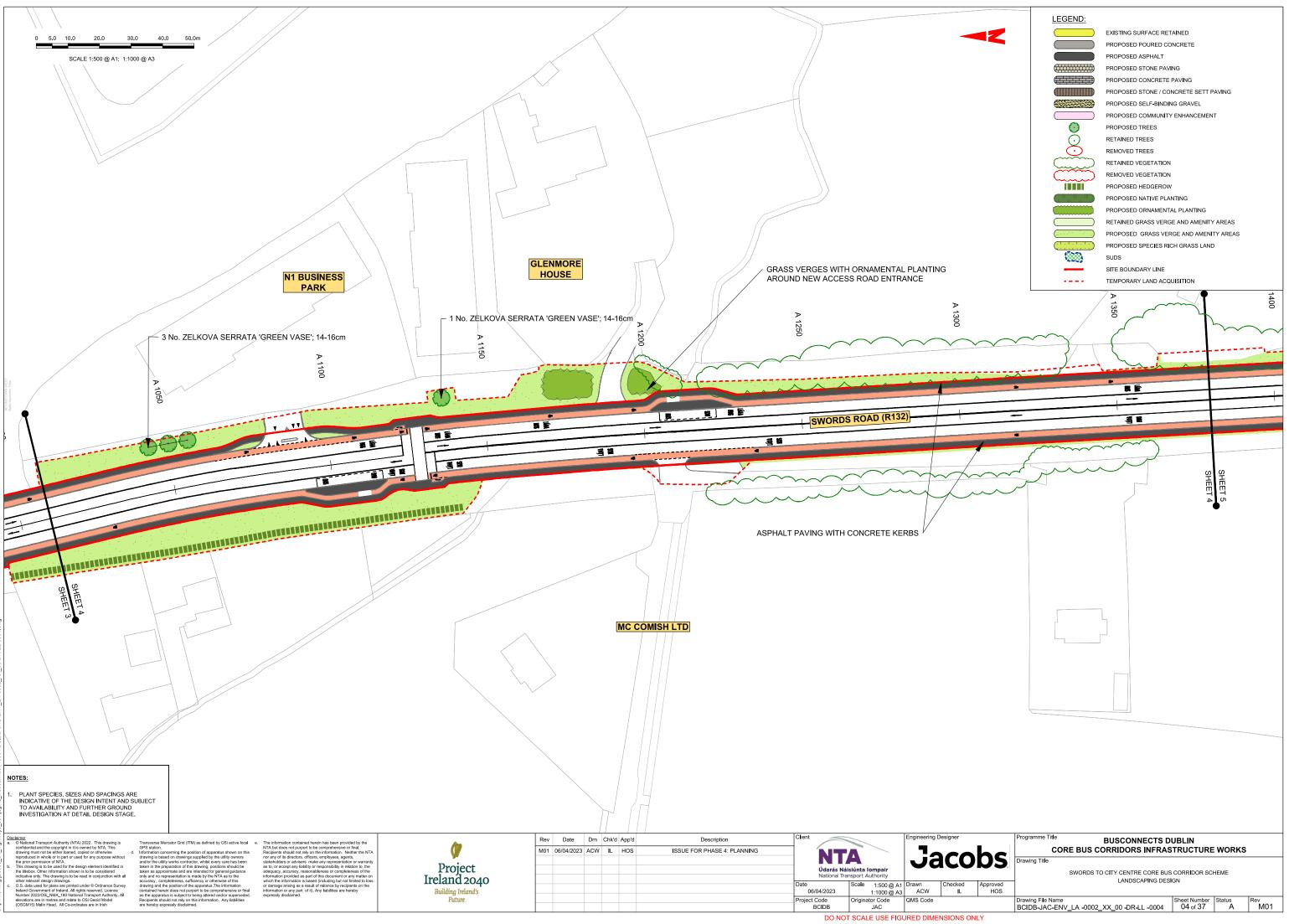


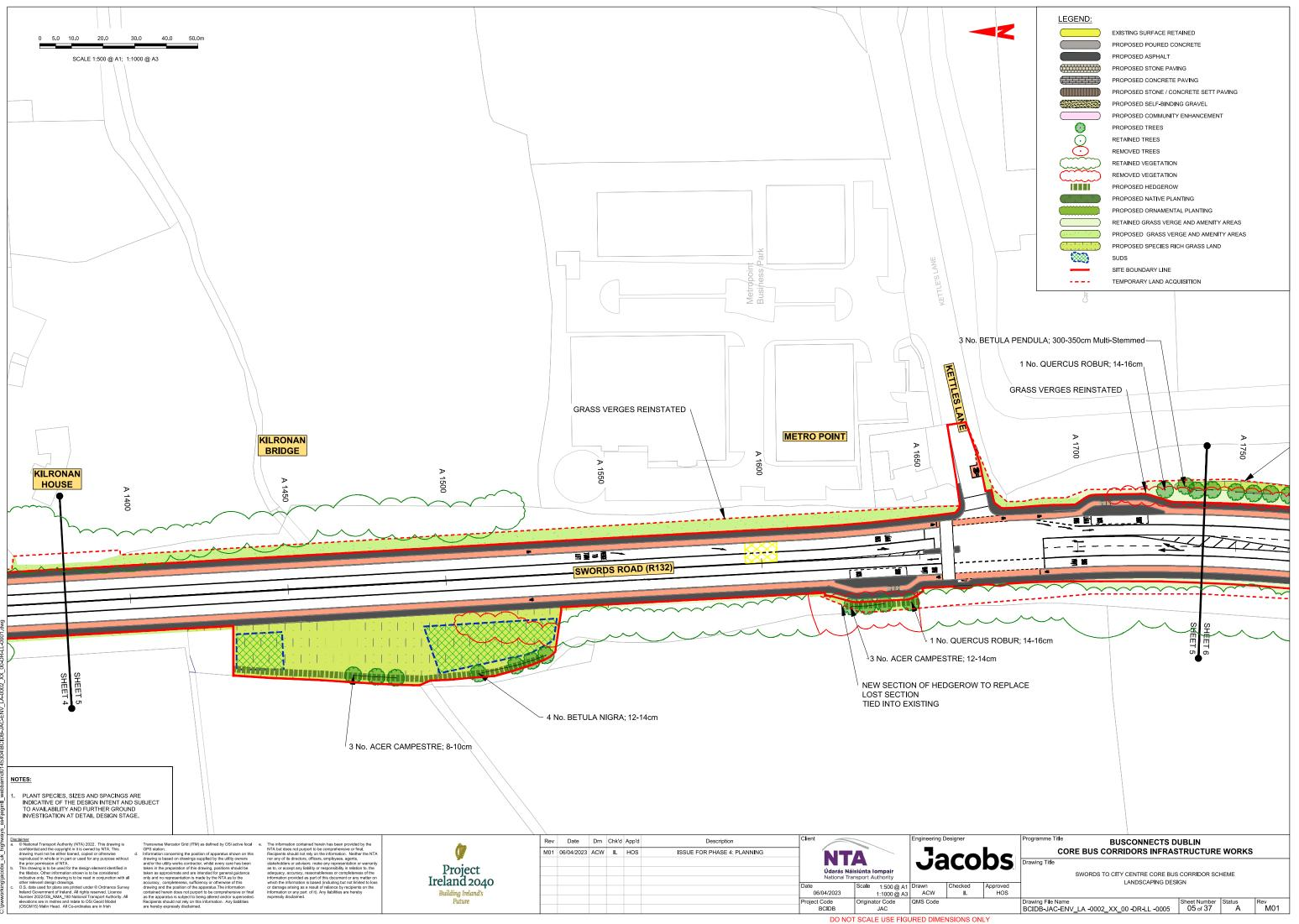
/	
$\langle \rangle$	
\langle	
,	
$\langle \rangle$	
$V \rightarrow$	P 650
17	° °
X /	
	P 20
271	
for	
<i>مر</i> مہ	
	LEGEND:
	EXISTING SURFACE RETAINED
	PROPOSED POURED CONCRETE
	PROPOSED ASPHALT
	PROPOSED STONE PAVING
	PROPOSED CONCRETE PAVING
	(PROPOSED STONE / CONCRETE SETT PAVING
	PROPOSED SELF-BINDING GRAVEL
	PROPOSED COMMUNITY ENHANCEMENT
	PROPOSED TREES
	RETAINED TREES
	RETAINED VEGETATION
	REMOVED VEGETATION
	PROPOSED NATIVE PLANTING
	PROPOSED ORNAMENTAL PLANTING
	RETAINED GRASS VERGE AND AMENITY AREAS
	PROPOSED GRASS VERGE AND AMENITY AREAS
	PROPOSED SPECIES RICH GRASS LAND
	SUDS SUDS
	Programma Title
	BUSCONNECTS DUBLIN
bs	CORE BUS CORRIDORS INFRASTRUCTURE WORKS Drawing Title
N 3	SWORDS TO CITY CENTRE CORE BUS CORRIDOR SCHEME
Approved	LANDSCAPING DESIGN
HOS	
	Drawing File Name Sheet Number Status Rev BCIDB-JAC-ENV_LA -0002_XX_00 -DR-LL -0002 02 of 37 A M01

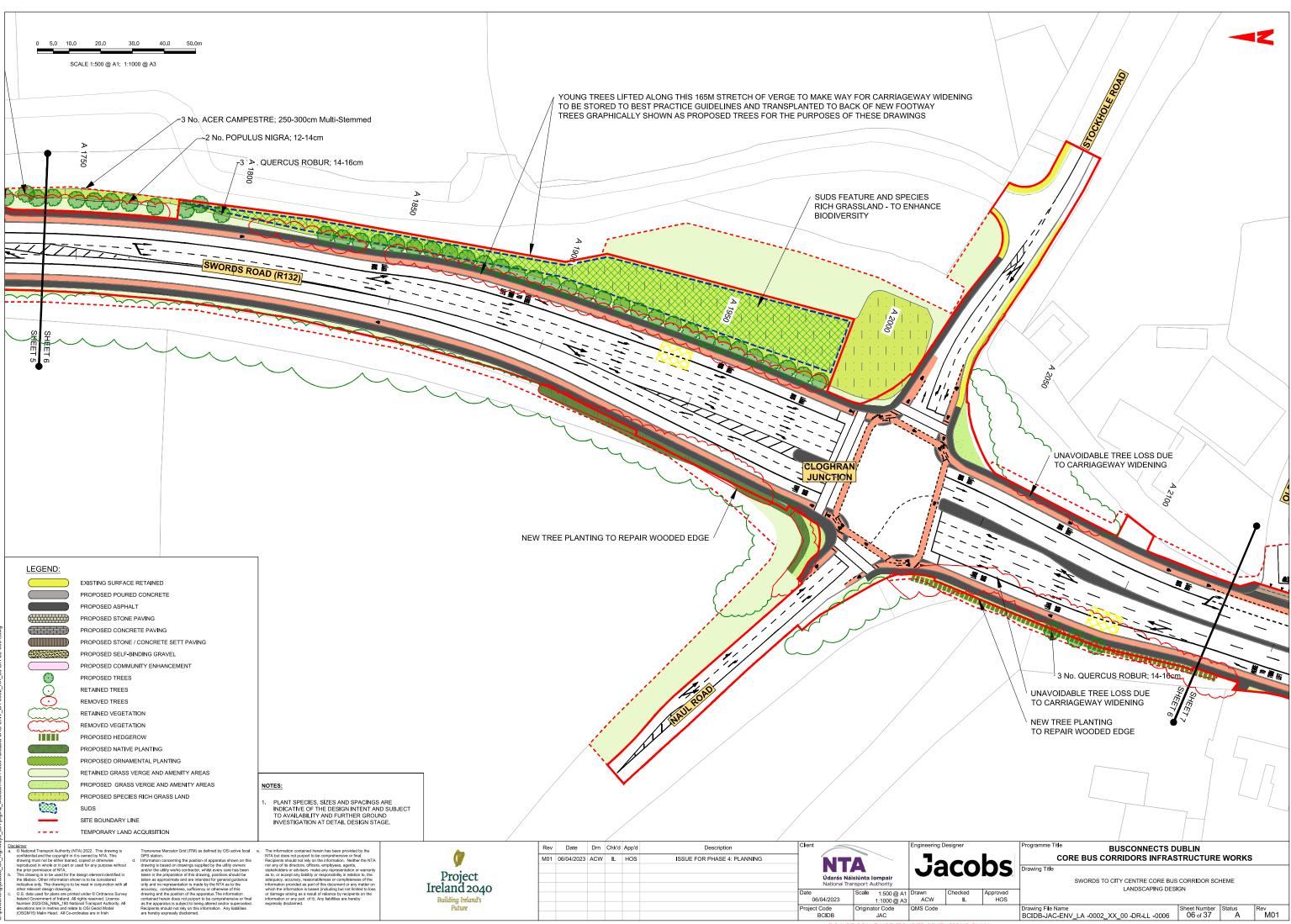


		ACTORN OR TO A T
A 950	SWORDS ROAT	A 1000
	SWORDS RO	
KACO VERG	E REINSTATED	SHEET 4
		EXISTING SURFACE RETAINED PROPOSED POURED CONCRETE PROPOSED ASPHALT PROPOSED STONE PAVING PROPOSED CONCRETE PAVING PROPOSED STONE / CONCRETE SETT PAVING PROPOSED COMMUNITY ENHANCEMENT PROPOSED TREES RETAINED TREES RETAINED TREES RETAINED VEGETATION REMOVED VEGETATION PROPOSED HEDGEROW PROPOSED NATIVE PLANTING PROPOSED ORNAMENTAL PLANTING RETAINED GRASS VERGE AND AMENITY AREAS PROPOSED GRASS VERGE AND AMENITY AREAS PROPOSED SPECIES RICH GRASS LAND
	Programme Title	SUDS SITE BOUNDARY LINE TEMPORARY LAND ACQUISITION BUSCONNECTS DUBLIN
Approved HOS	Drawing Title	CORRIDORS INFRASTRUCTURE WORKS
NLY	Drawing File Name BCIDB-JAC-ENV_LA -0002	2_XX_00 -DR-LL -0003 Sheet Number 03 of 37 A M01

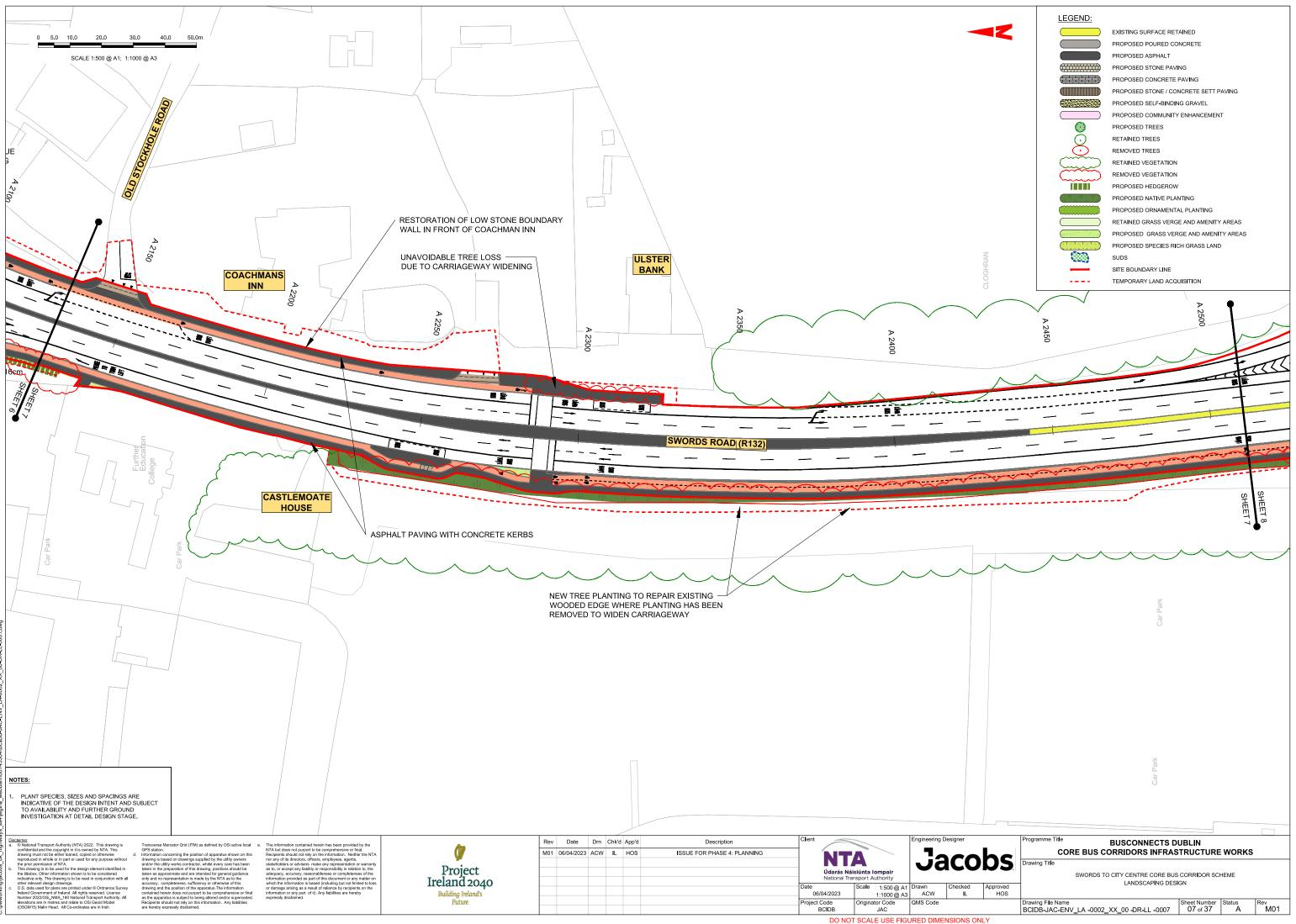
 \mathbf{Z}

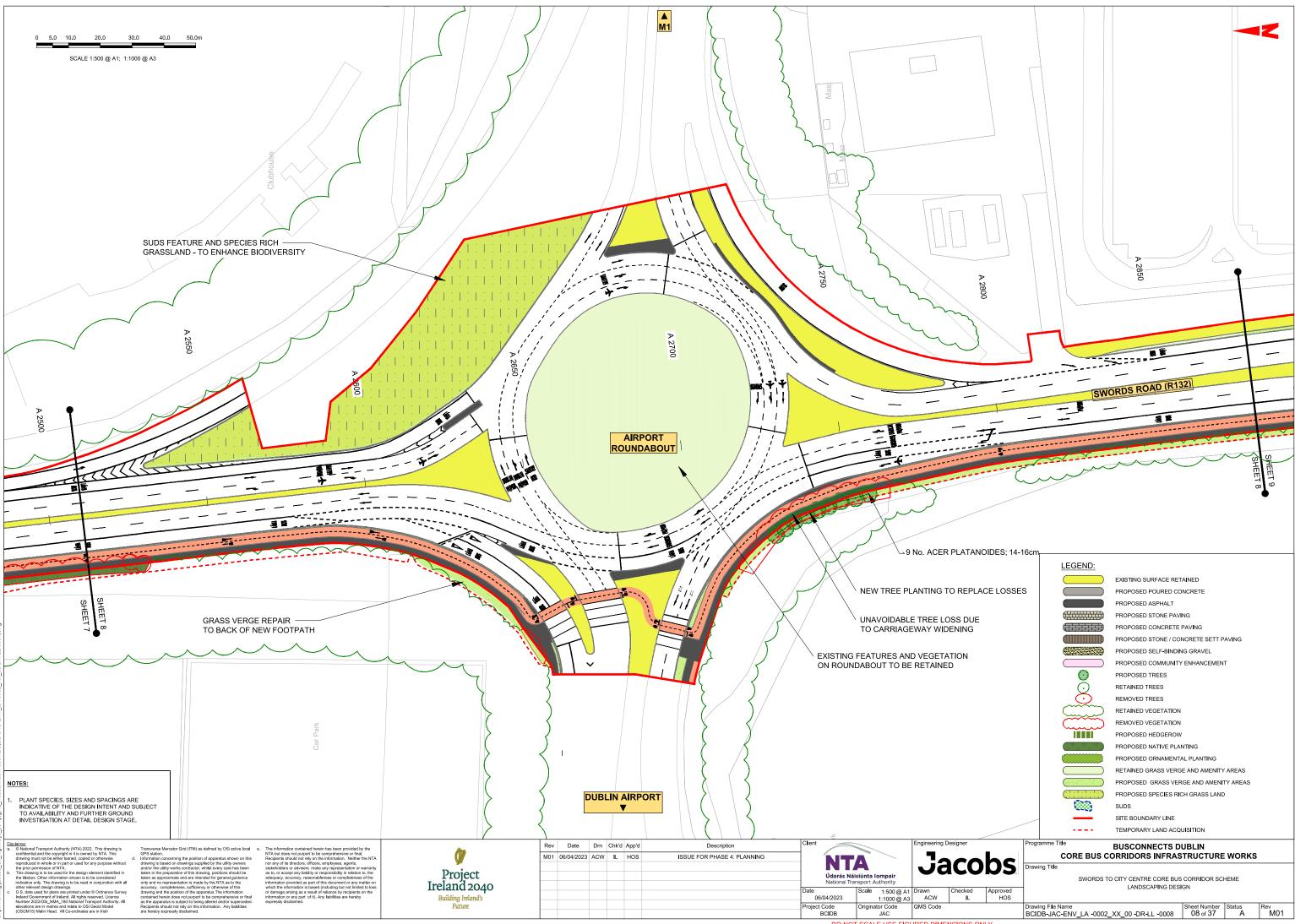


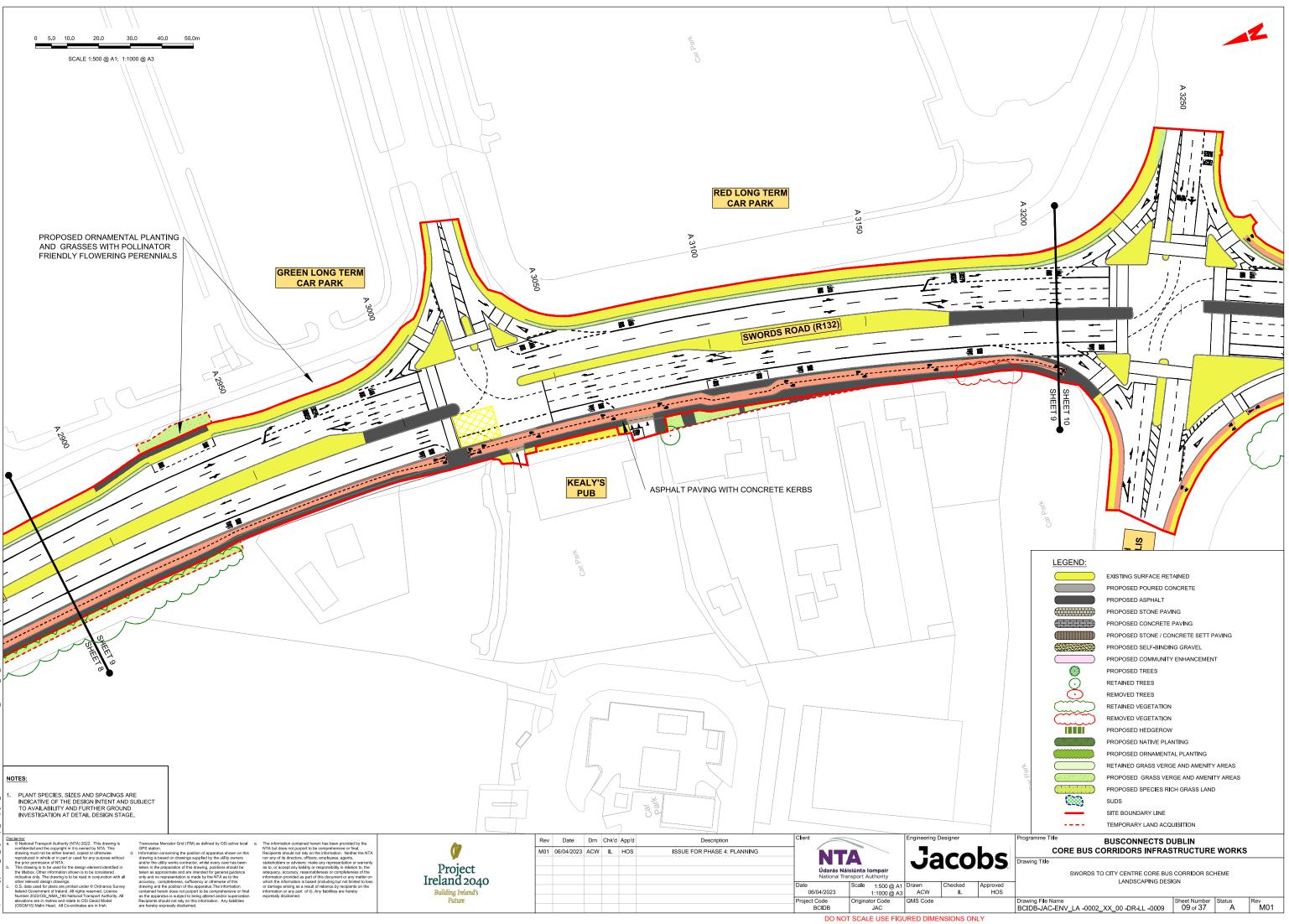


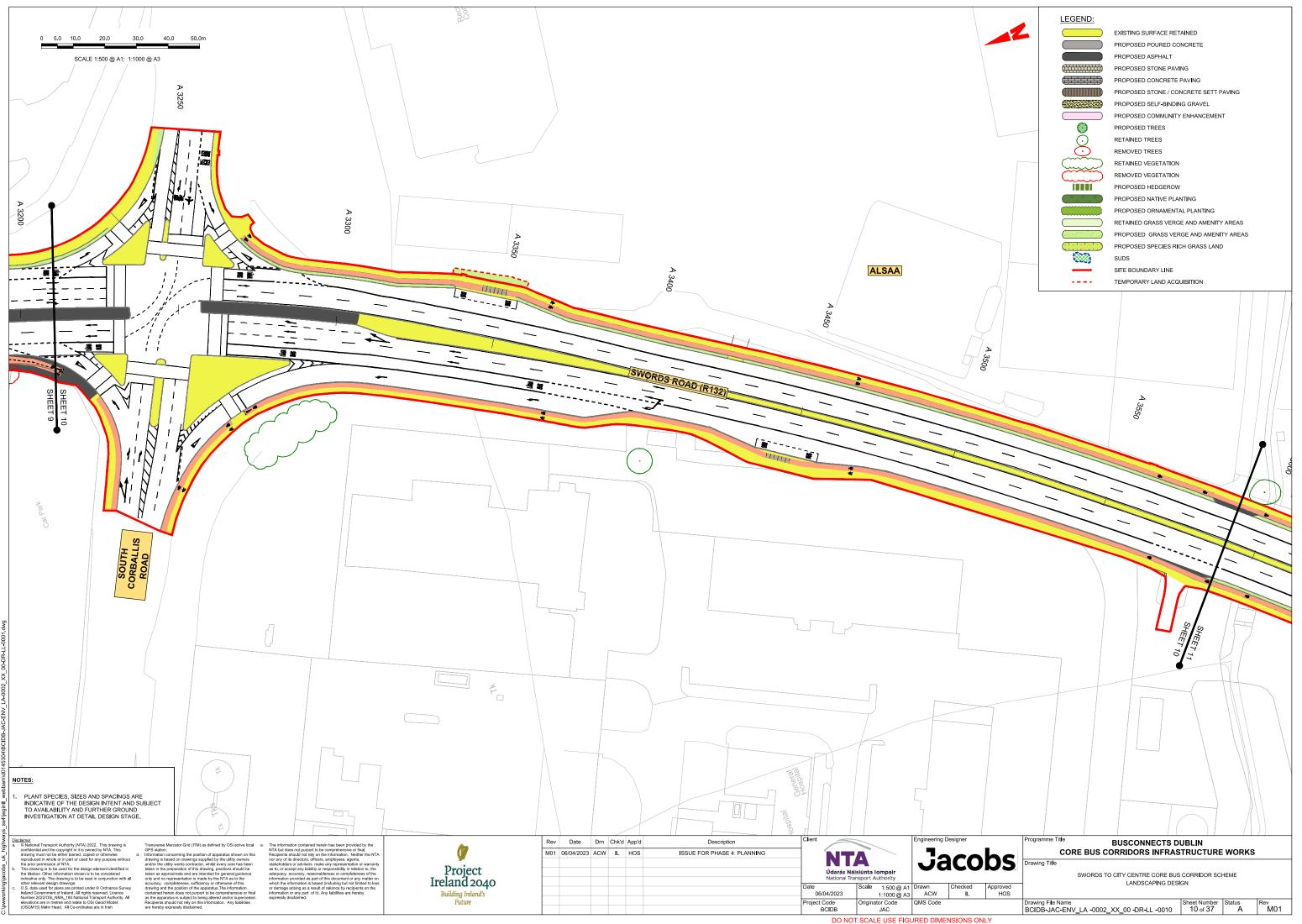


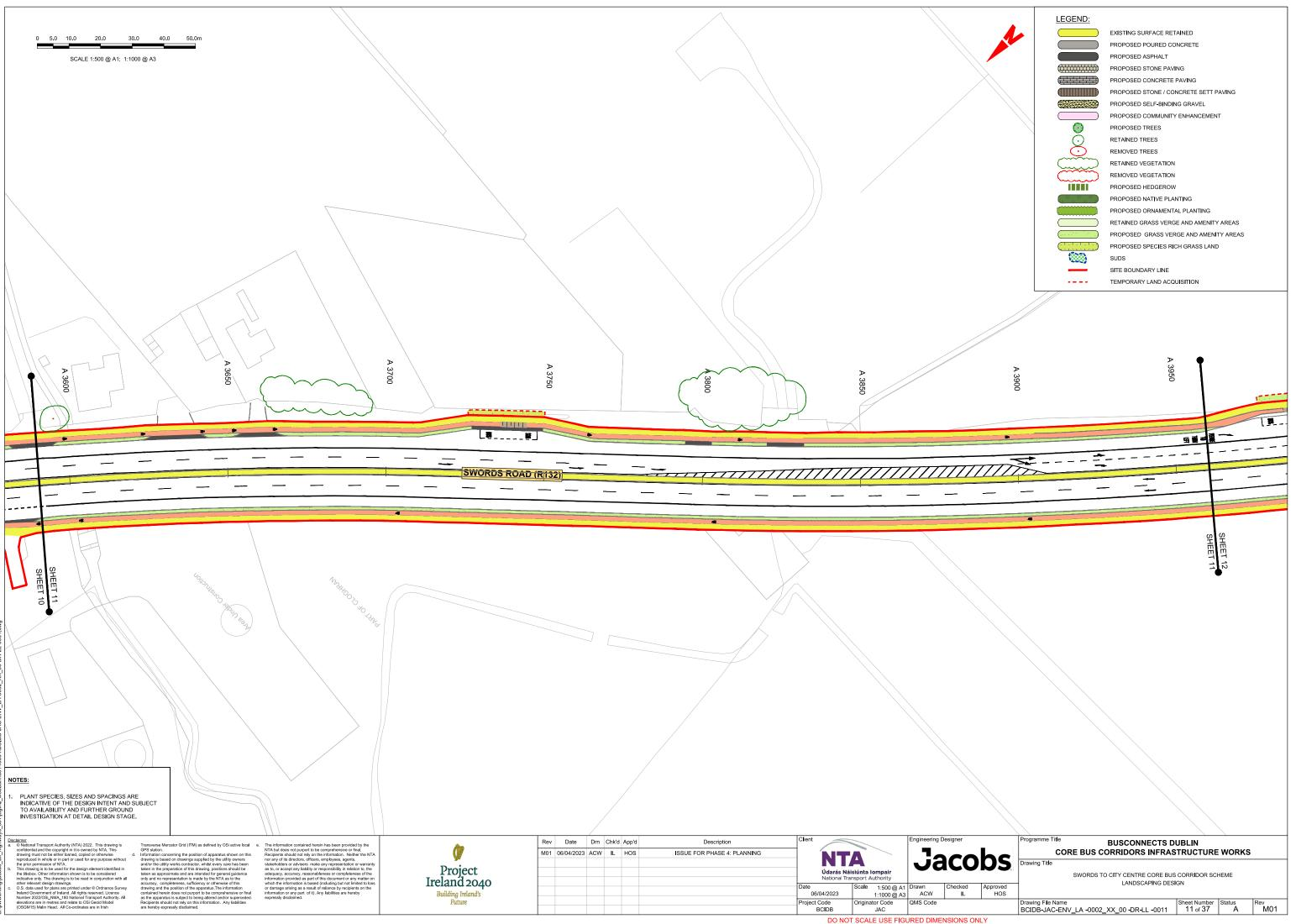
DO NOT SCALE USE FIGURED DIMENSIONS ONLY

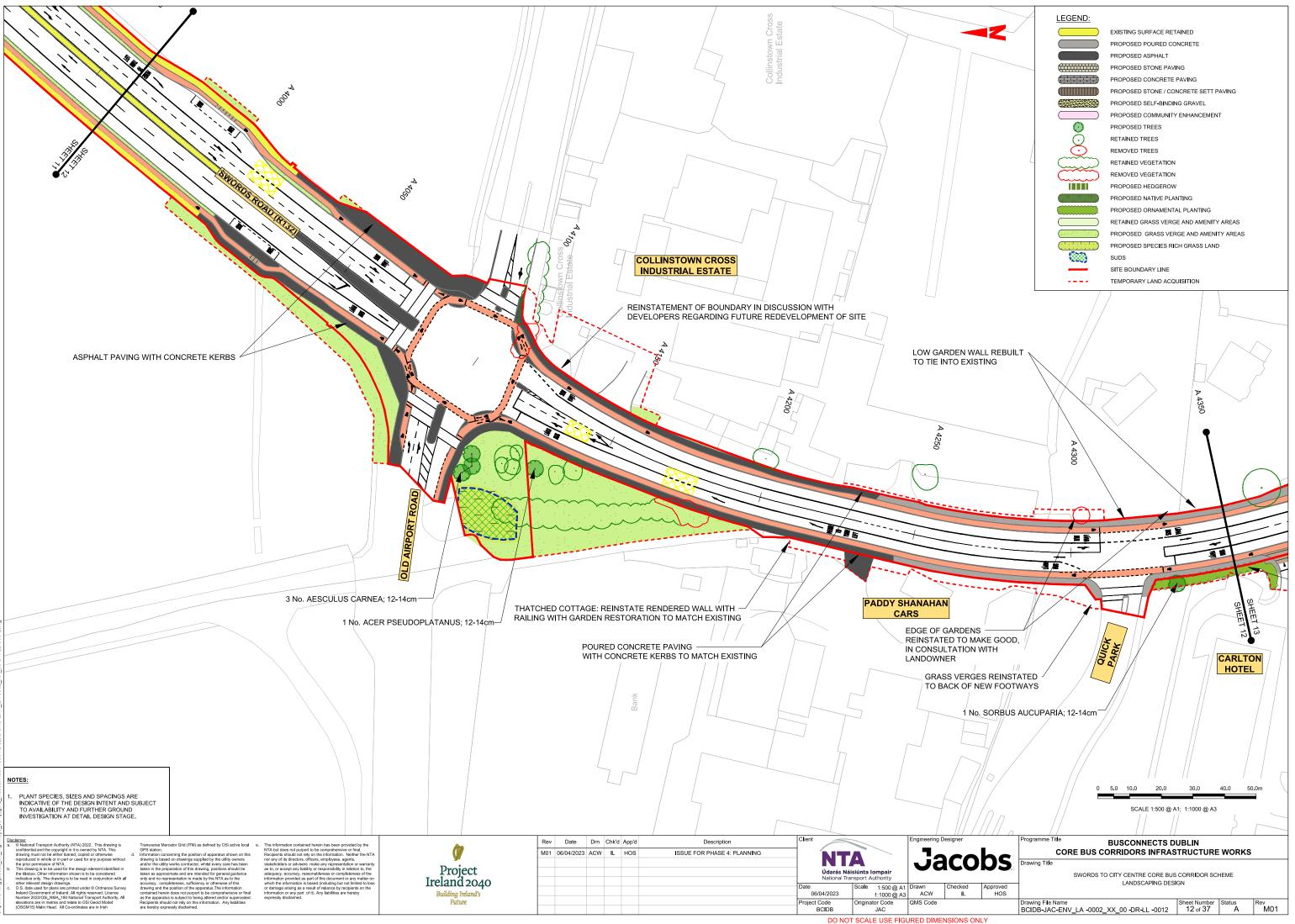


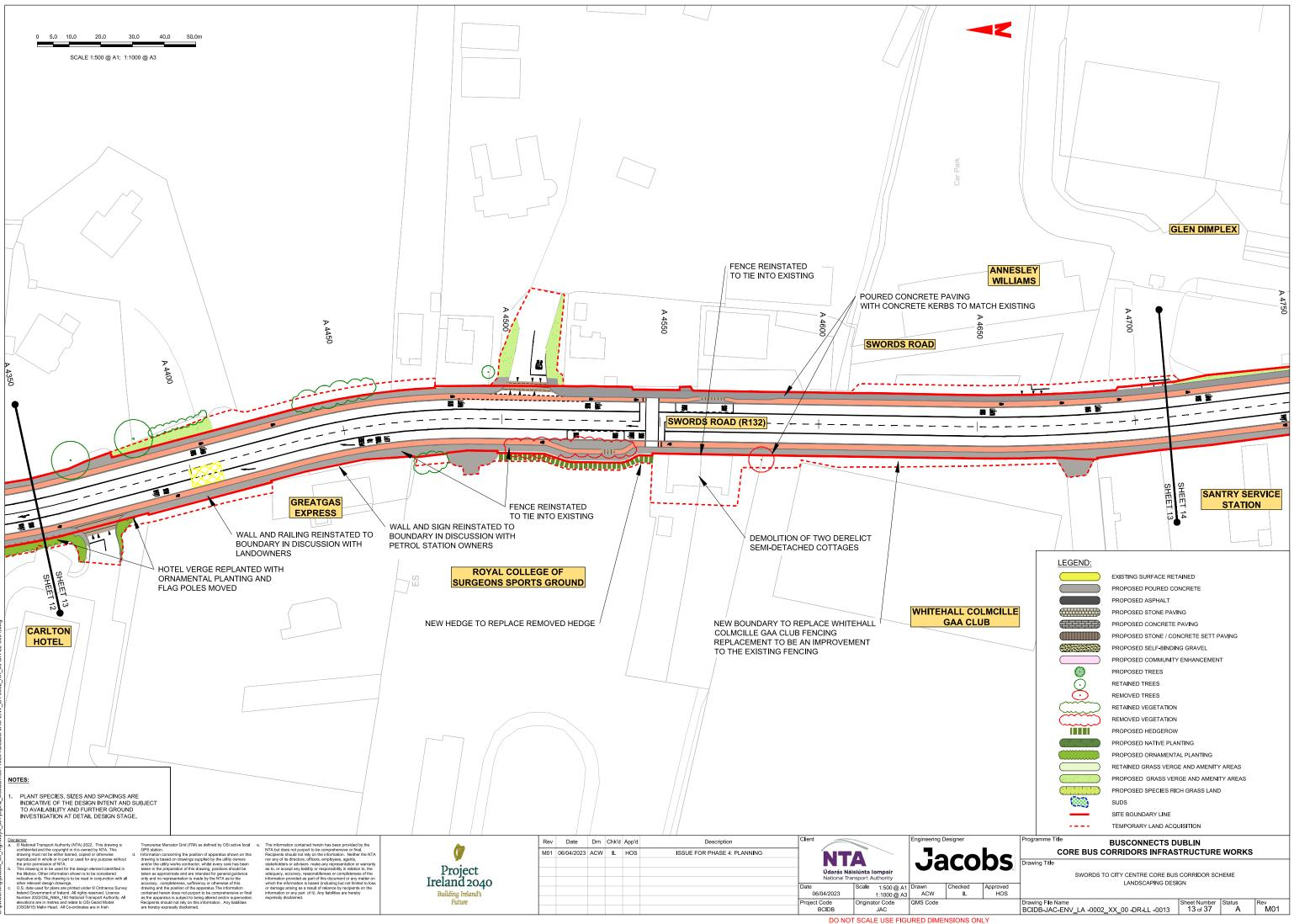


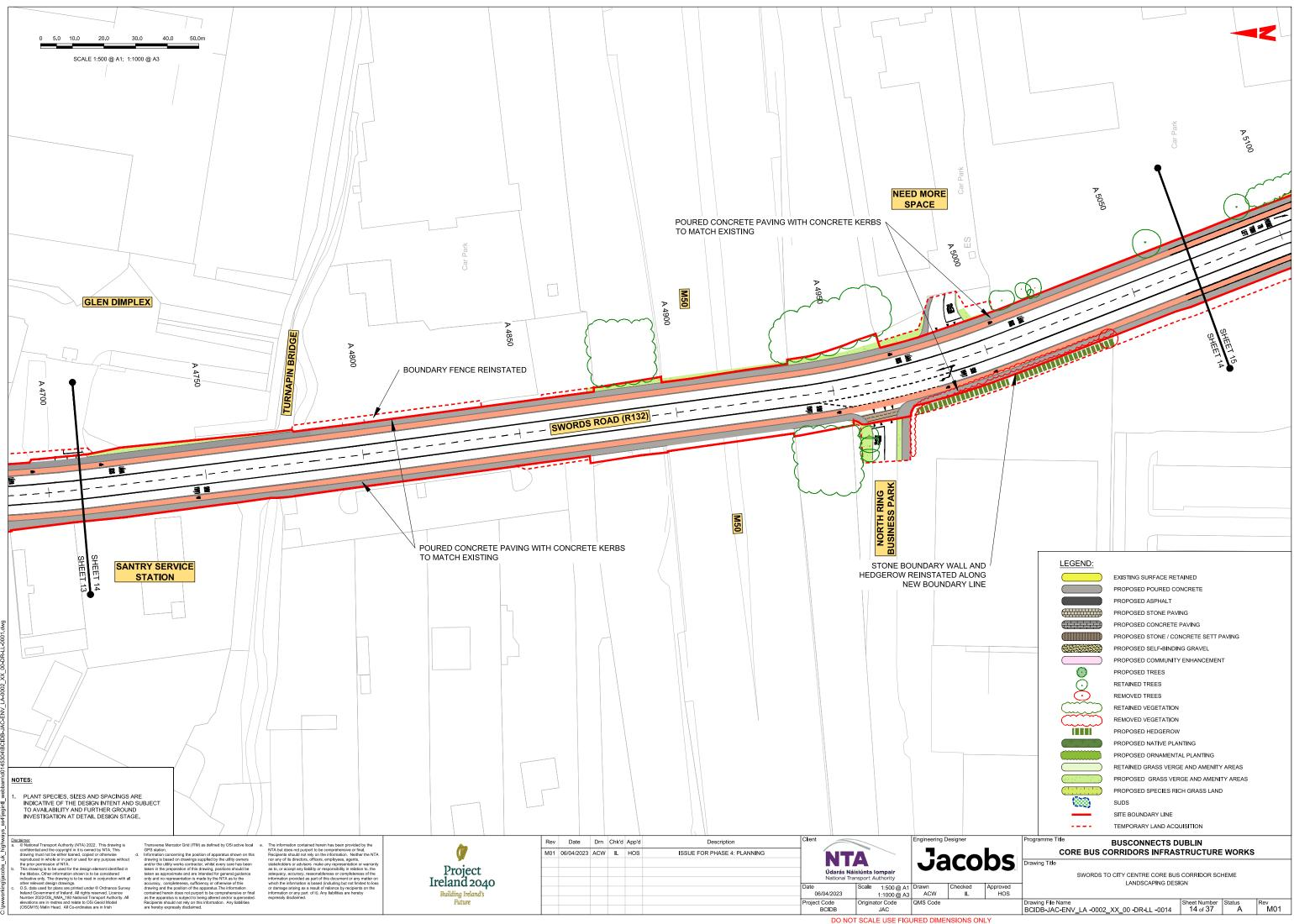


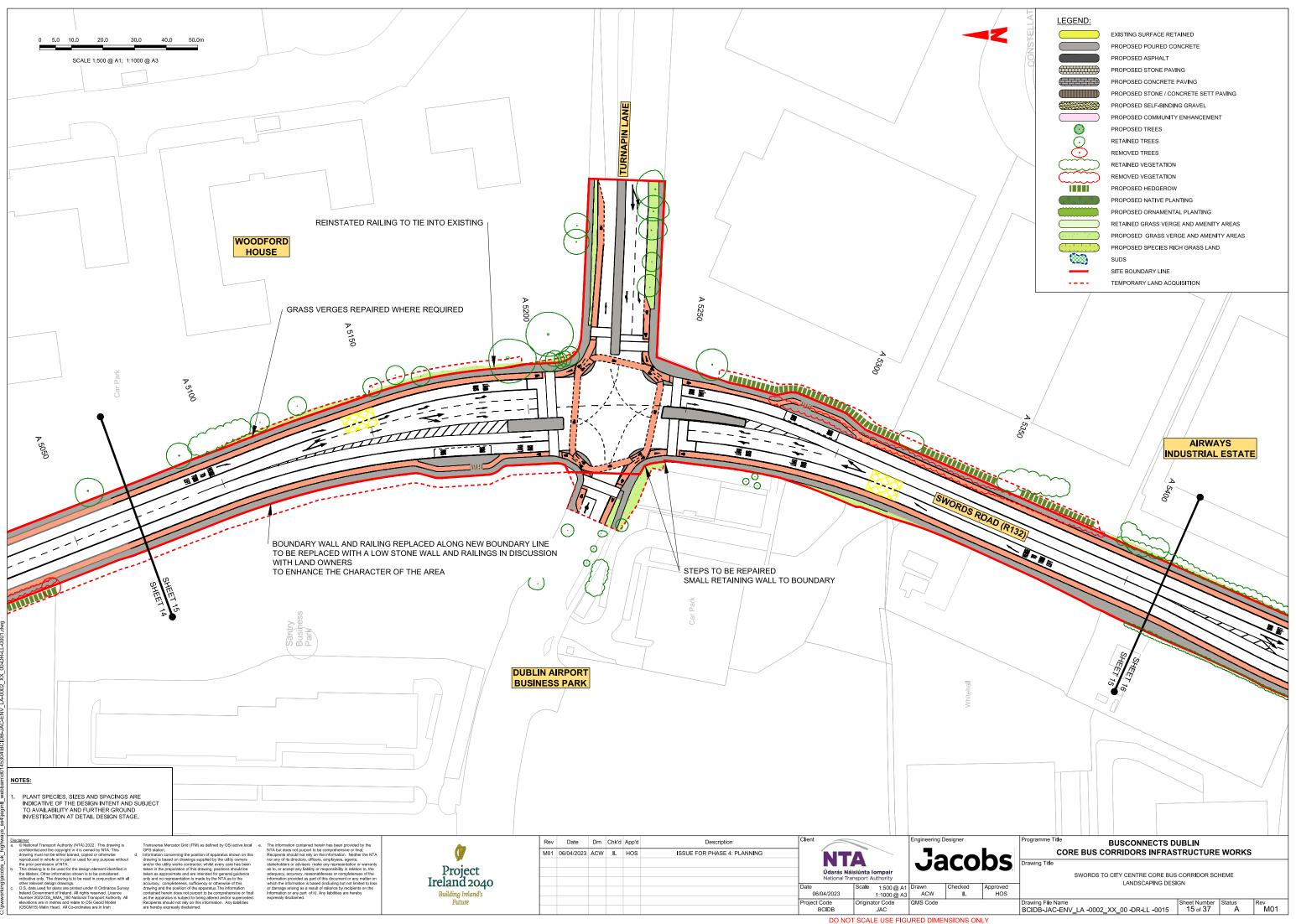


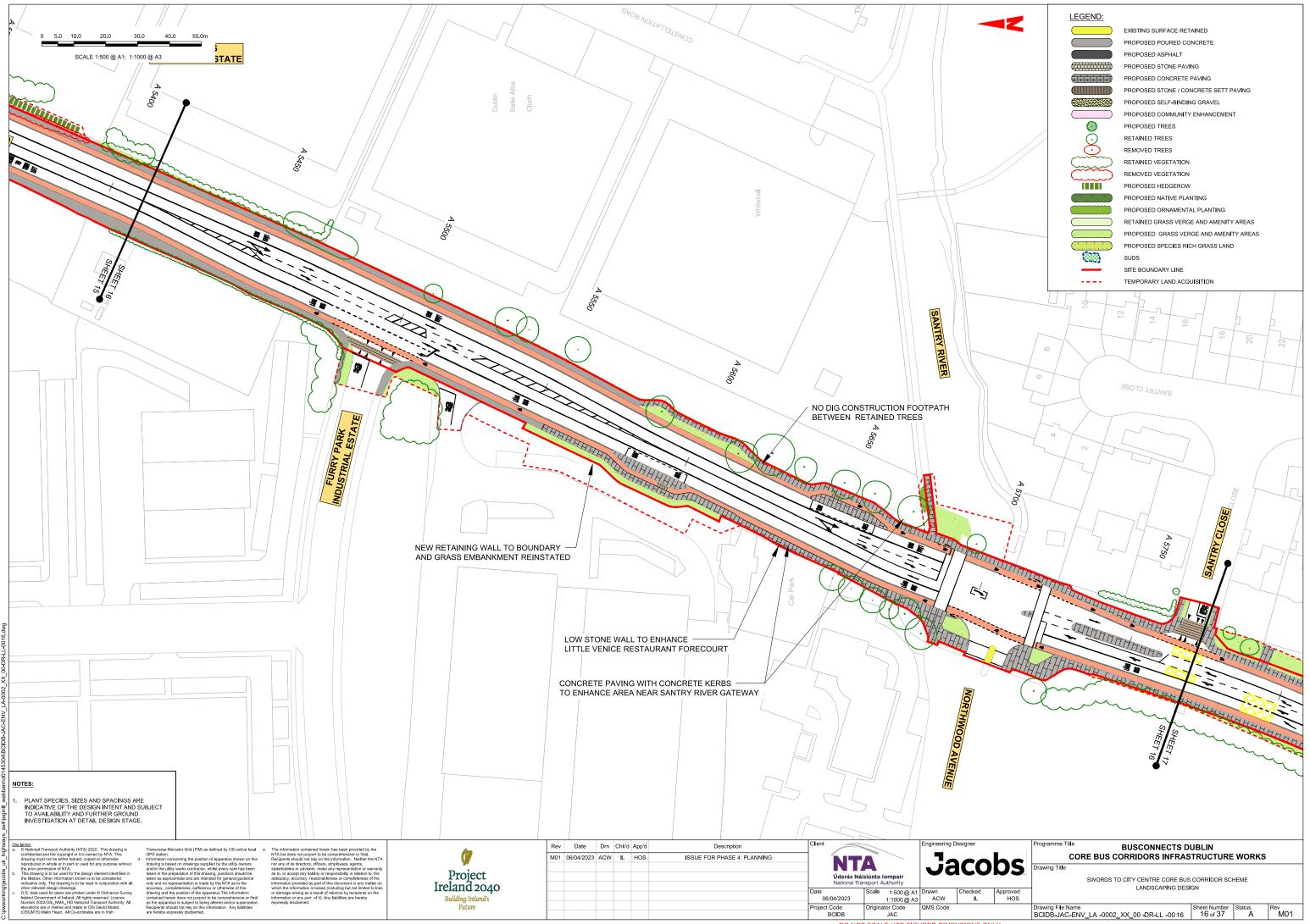




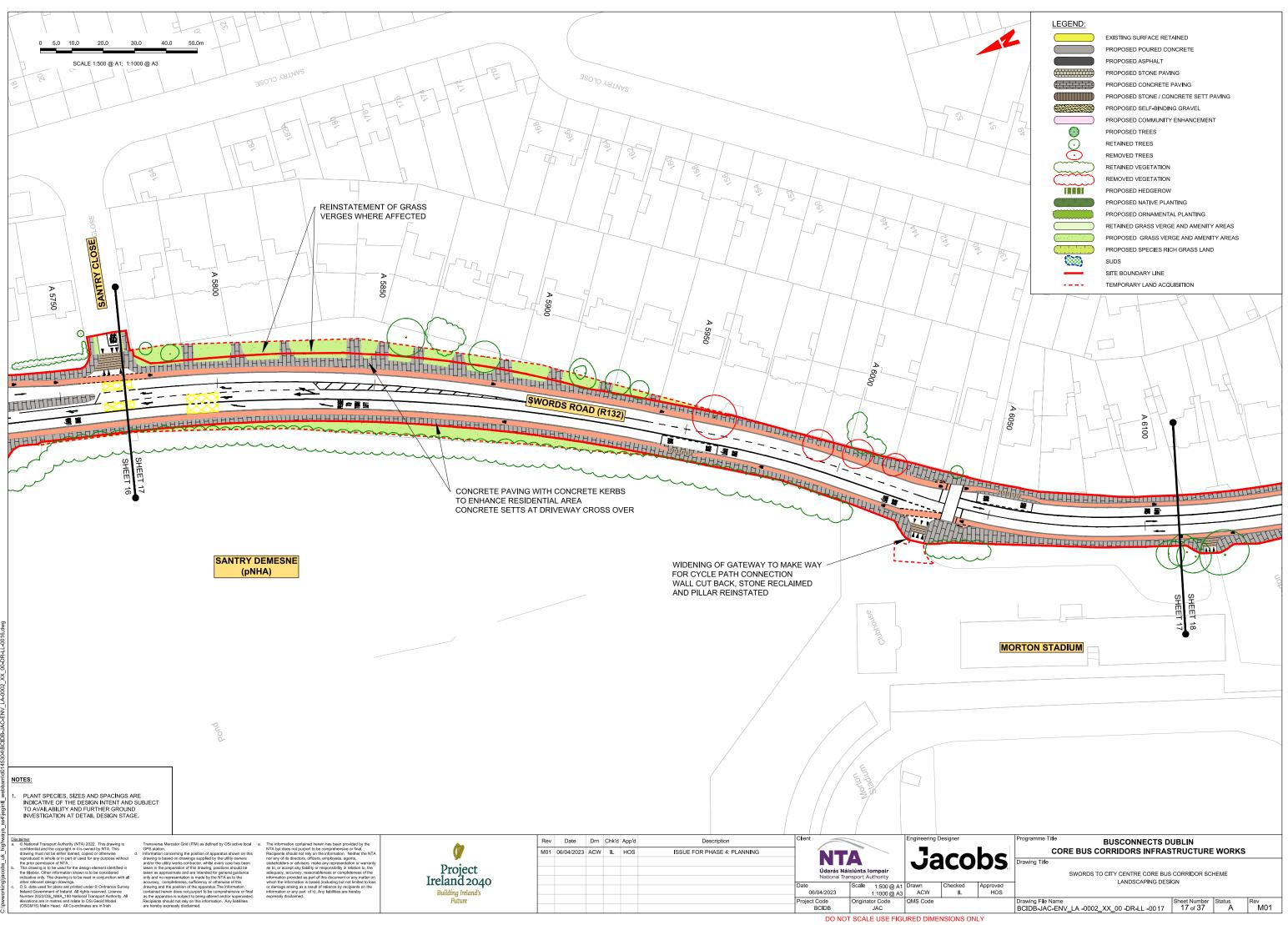


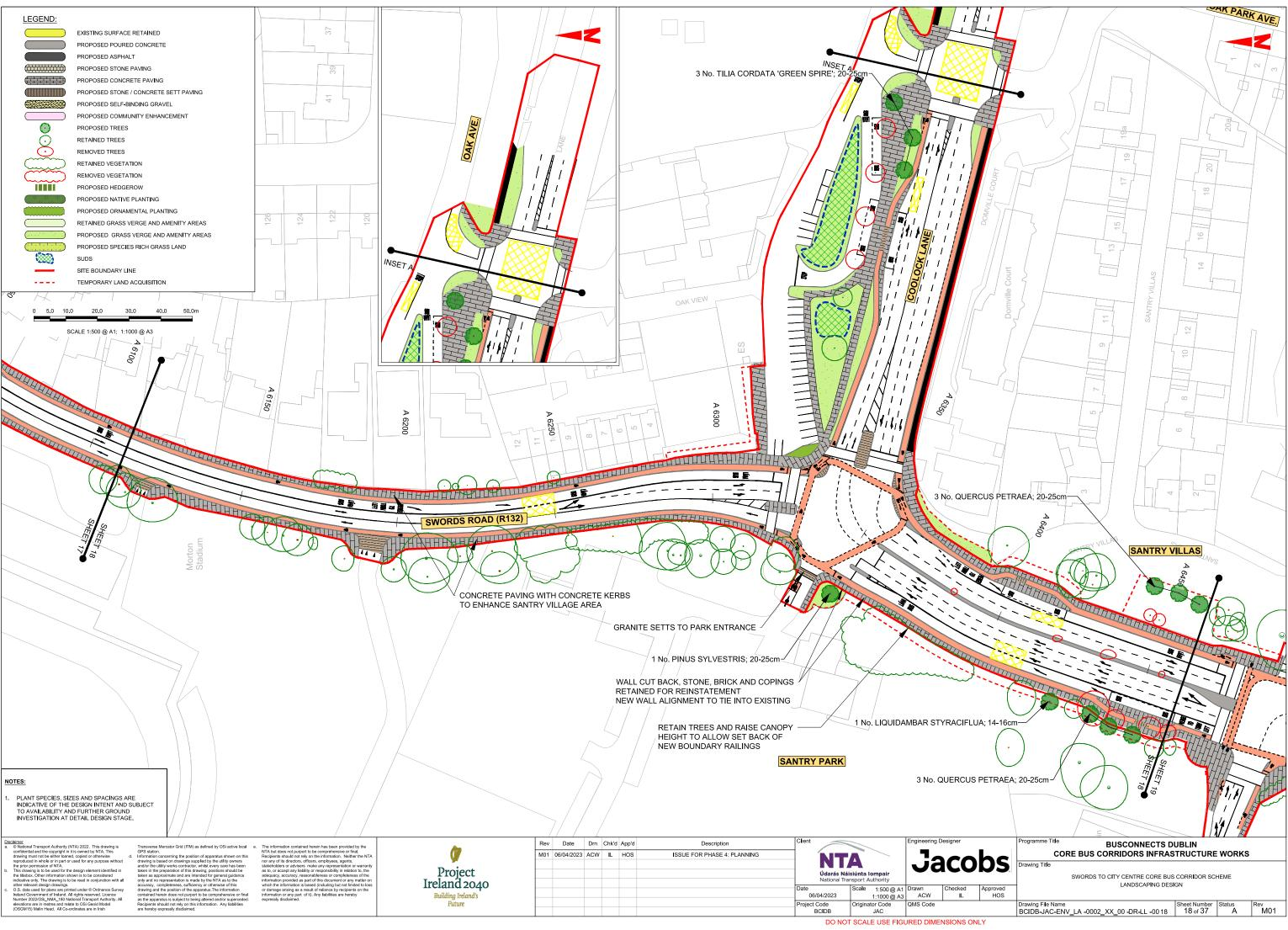




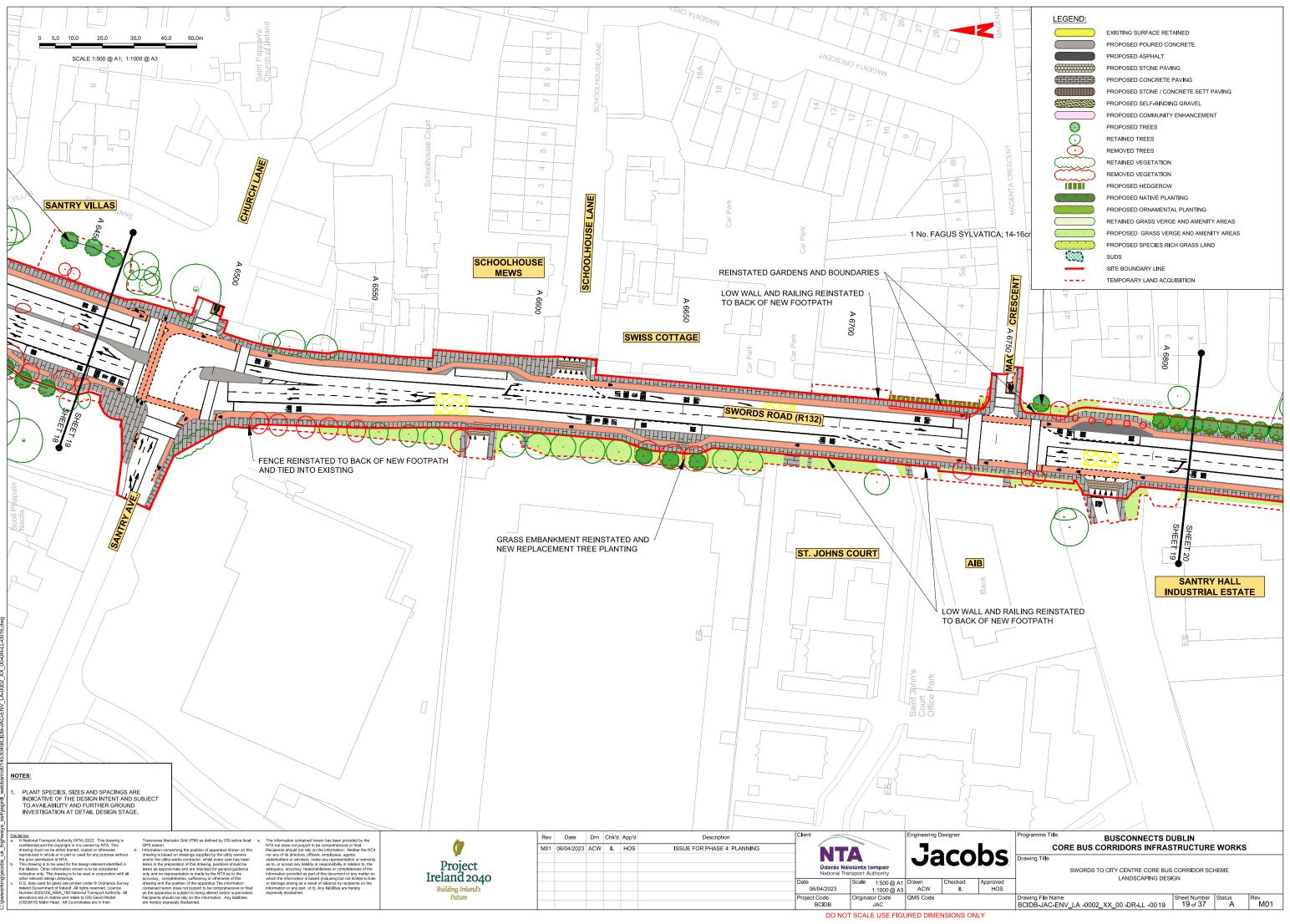


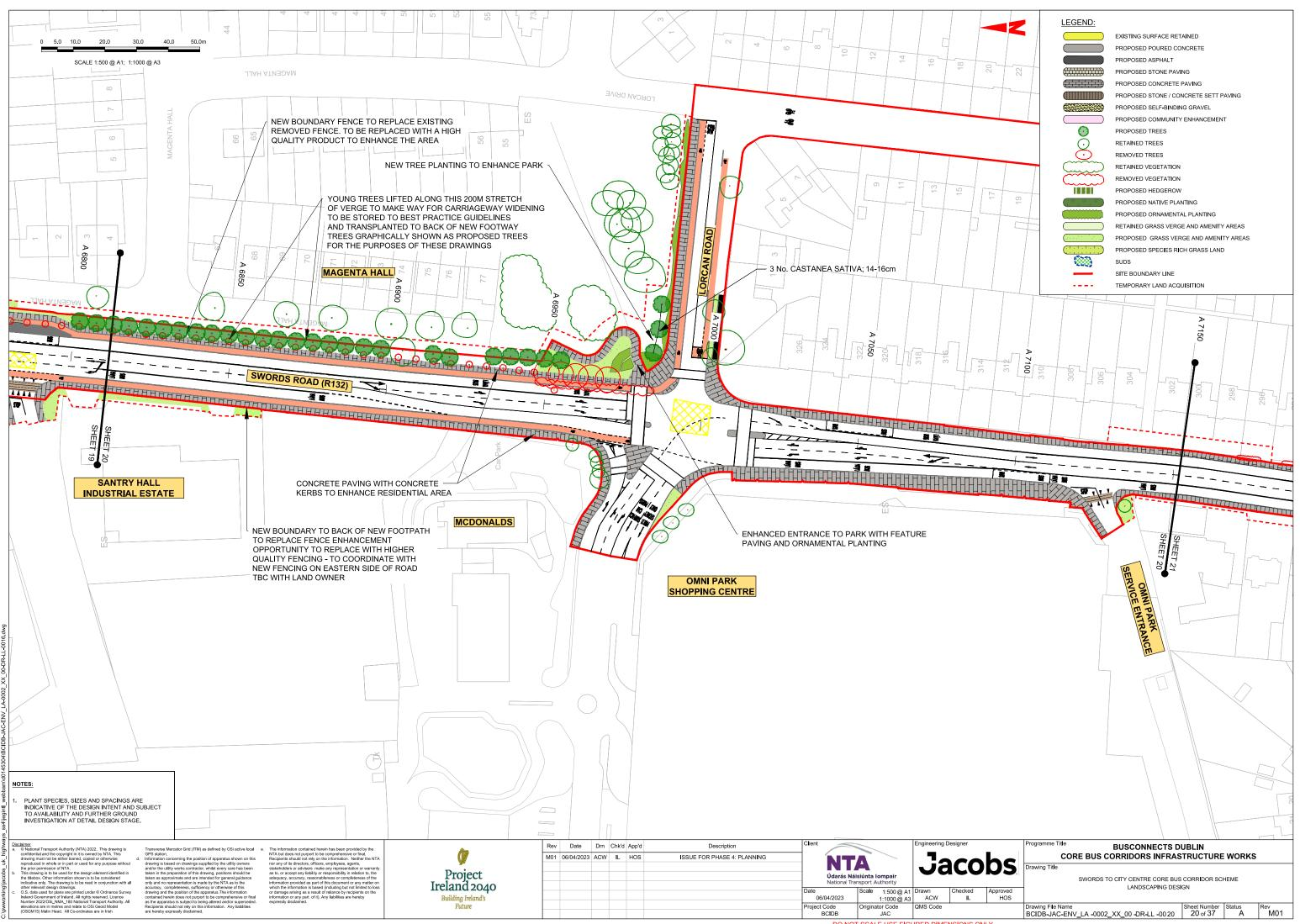
DO NOT SCALE USE FIGURED DIMENSIONS ONLY





\pwworking\jacobs_uk_highways_ss4\jegintI_webbam\d0145304\BCIDB-JAC-E





DO NOT SCALE USE FIGURED DIMENSIONS ONLY

